SECTION 3
PAGE 1
RELEASE: 1

ISSUED: DECEMBER 27, 2004 EFFECTIVE: JANUARY 1, 2005

### LOCAL SERVING AREAS AND LOCAL CALLING AREAS

## 3.1 GENERAL

Residence Local Service provides the Customer with an access line, optional features, and usage within a Local Calling Area for the transmission of two-way interactive switched voice or data communications. This service is offered within certain areas of Utah as defined in maps accompanying this Price List. The Company reserves the right to offer services under a phased-in schedule such that the local serving area will expand as technical capability expands.

### 3.2 LOCAL SERVING AREA

The area in which the Company has the capability to provide Residence Local Service. This Local Serving Area is defined by maps following this Section.

### 3.3 LOCAL CALLING AREA

The area in which a Customer of Residence Local Service may complete calls without a toll charge.

SECTION 3
PAGE 2
RELEASE: 1

ISSUED: DECEMBER 27, 2004 EFFECTIVE: JANUARY 1, 2005

### LOCAL SERVING AREAS AND LOCAL CALLING AREAS

## 3.4 LIST OF LOCAL SERVING AREAS AND LOCAL CALLING AREAS

Listed below are Local Serving Areas and the corresponding Local Calling Areas in which customers may complete calls without a toll charge.

### LOCAL SERVING AREA

#### LOCAL CALLING AREA

Alpine American Fork, Goshen, Lehi, Orem, Payson,

Pleasant Grove, Provo, Salem, Santaquin,

Spanish Fork, Springville

Centerville Bountiful, Cottonwood, Draper, Farmington,

Holladay, Kaysville, Kearns, Magna, Midvale, Murray, Riverton, Salt Lake City, North Salt

Lake City, South Salt Lake City.

Clinton Clearfield, East Layton, Huntsville, Kaysville,

Morgan, Mountain Green, Ogden.

Draper Bountiful, Cottonwood, Draper, Farmington,

Holladay, Kearns, Magna, Midvale, Riverton, Salt Lake City, North Salt Lake City, South Salt

Lake City

Harrisville Clearfield, East Layton, Huntsville, Kaysville,

Morgan, Mountain Green, Ogden.

SECTION 3
PAGE 3
RELEASE: 1

ISSUED: DECEMBER 27, 2004 EFFECTIVE: JANUARY 1, 2005

#### LOCAL SERVING AREAS AND LOCAL CALLING AREAS

# 3.4 LIST OF LOCAL SERVING AREAS AND LOCAL CALLING AREAS (CONT'D)

Herriman Bountiful, Cottonwood, Draper, Holladay,

Kearns, Magna, Midvale, Murray, Riverton, Salt Lake City, North Salt Lake City, South Salt

Lake City

Holladay Bountiful, Cottonwood, Draper, Kearns, Magna,

Midvale, Murray, Riverton, Salt Lake City, North Salt Lake City, South Salt Lake City

Kearns Bountiful, Cottonwood, Draper, Holladay,

Magna, Midvale, Murray, Riverton, Salt Lake City, North Salt Lake City, South Salt Lake

City

Magna Bountiful, Cottonwood, Draper, Holladay,

Kearns, Midvale, Murray, Riverton, Salt Lake City, North Salt Lake City, South Salt Lake

City

Murray Bountiful, Cottonwood, Draper, Farmington,

Holladay, Kearns, Magna, Midvale, Riverton, Salt Lake City, North Salt Lake City, South Salt

Lake City

Salt Lake City

SECTION 3
PAGE 4
RELEASE: 1

ISSUED: DECEMBER 27, 2004 EFFECTIVE: JANUARY 1, 2005

## LOCAL SERVING AREAS AND LOCAL CALLING AREAS

# 3.4 LIST OF LOCAL SERVING AREAS AND LOCAL CALLING AREAS (CONT'D)

LOCAL SERVING AREA	LOCAL CALLING AREA
North Ogden	Clearfield, East Layton, Huntsville, Kaysville, Morgan, Mountain Green, Ogden
North Salt Lake City	Bountiful, Cottonwood, Draper, Farmington, Holladay, Kaysville, Kearns, Magna, Midvale, Murray, Riverton, Salt Lake City, North Salt Lake City, South Salt Lake City
Ogden City	Clearfield, East Layton, Huntsville, Kaysville, Morgan, Mountain Green, Ogden
Orem	American Fork, Goshen, Heber, Lehi, Payson, Pleasant Grove, Provo, Salem, Santaquin, Spanish Fork, Springville
900 Bitner Road Park City	Park City, Snyderville Basin
Park City	Park City, Snyderville Basin
Provo City	American Fork, Goshen, Heber, Lehi, Orem, Payson, Pleasant Grove, Salem, Santaquin, Spanish Fork, Springville
Riverdale	Clearfield, East Layton, Huntsville, Kaysville, Morgan, Mountain Green, Ogden.

Bountiful, Cottonwood, Draper, Farmington, Holladay, Kaysville, Kearns, Magna, Midvale, Murray, Riverton, Salt Lake City, North Salt

Lake City, South Salt Lake City

SECTION 3
PAGE 5
RELEASE: 1

ISSUED: DECEMBER 27, 2004 EFFECTIVE: JANUARY 1, 2005

# LOCAL SERVING AREAS AND LOCAL CALLING AREAS

# 3.4 LIST OF LOCAL SERVING AREAS AND LOCAL CALLING AREAS (CONT'D)

LOCAL SERVING AREA	LOCAL CALLING AREA
48 West 300 South Salt Lake City	Bountiful, Cottonwood, Draper, Farmington, Holladay, Kaysville, Kearns, Magna, Midvale, Murray, Riverton, Salt Lake City, North Salt Lake City, South Salt Lake City
731 South 300 East Salt Lake City	Bountiful, Cottonwood, Draper, Farmington, Holladay, Kaysville, Kearns, Magna, Midvale, Murray, Riverton, Salt Lake City, North Salt Lake City, South Salt Lake City
2200 Foothill Drive Salt Lake City	Bountiful, Cottonwood, Draper, Farmington, Holladay, Kaysville, Kearns, Magna, Midvale, Murray, Riverton, Salt Lake City, North Salt Lake City, South Salt Lake City
1155 East 2100 South Salt Lake City	Bountiful, Cottonwood, Draper, Farmington, Holladay, Kaysville, Kearns, Magna, Midvale, Murray, Riverton, Salt Lake City, North Salt Lake City, South Salt Lake City
9600 South 225 West Sandy	Bountiful, Cottonwood, Draper, Farmington, Holladay, Kaysville, Kearns, Magna, Midvale, Murray, Riverton, Salt Lake City, North Salt Lake City, South Salt Lake City

LOCAL SERVING AREA

Sandy

SECTION 3
PAGE 6
RELEASE: 1

ISSUED: DECEMBER 27, 2004 EFFECTIVE: JANUARY 1, 2005

#### LOCAL SERVING AREAS AND LOCAL CALLING AREAS

# 3.4 LIST OF LOCAL SERVING AREAS AND LOCAL CALLING AREAS (CONT'D)

LOCAL SERVING TIKEA	LOCAL CALLING TIKEA

9425 South Riverside Drive Bountiful, Cottonwood, Draper, Farmington,

Holladay, Kaysville, Kearns, Magna, Midvale, Murray, Riverton, Salt Lake City, North Salt

LOCAL CALLING AREA

Lake City, South Salt Lake City

South Ogden City Clearfield, East Layton, Huntsville, Kaysville,

Morgan, Mountain Green, Ogden.

South Salt Lake City Bountiful, Cottonwood, Draper, Farmington,

Holladay, Kaysville, Kearns, Magna, Midvale, Murray, Riverton, Salt Lake City, North Salt

Lake City, South Salt Lake City

Spanish Fork American Fork, Goshen, Lehi, Orem, Payson,

Pleasant Grove, Provo, Salem, Santaquin,

Springville

Sunset Clearfield, East Layton, Huntsville, Kaysville,

Morgan, Mountain Green, Ogden.

Taylorsville Bountiful, Cottonwood, Draper, Farmington,

Holladay, Kearns, Magna, Midvale, Riverton, Salt Lake City, North Salt Lake City, South Salt

Lake City

LOCAL SERVING AREA

SECTION 3
PAGE 7
RELEASE: 1

ISSUED: DECEMBER 27, 2004 EFFECTIVE: JANUARY 1, 2005

### LOCAL SERVING AREAS AND LOCAL CALLING AREAS

# 3.4 LIST OF LOCAL SERVING AREAS AND LOCAL CALLING AREAS (CONT'D)

Washington Terrace	Clearfield, East Layton, Huntsville, Kaysville, Morgan, Mountain Green, Ogden.
West Bountiful	Bountiful, Cottonwood, Draper, Farmington, Holladay, Kaysville, Kearns, Magna, Midvale, Murray, Riverton, Salt Lake City, North Salt Lake City, South Salt Lake City.
Woodscross	Bountiful, Cottonwood, Draper, Farmington, Holladay, Kaysville, Kearns, Magna, Midvale, Murray, Riverton, Salt Lake City, North Salt Lake City, South Salt Lake City.

West Valley City Bountiful, Cottonwood, Draper, Farmington,

Holladay, Kearns, Magna, Midvale, Murray, Riverton, Salt Lake City, North Salt Lake City,

LOCAL CALLING AREA

South Salt Lake City

SECTION 3.5
PAGE 1
RELEASE: 1
EFFECTIVE: JANUARY 1, 2005

ISSUED: DECEMBER 27, 2004

### LOCAL SERVING AREAS AND LOCAL CALLING AREAS

# 3.5 LOCAL SERVING AREA MAPS

## 3.5.1 GENERAL

The following maps indicate the Company's Local Serving Areas.

DPU1 - Salt Lake City

DPU2 - Ogden

DPU3 - Provo, Orem

DPU4 - Draper

DPU5 - So. Salt Lake City, Kearns, Magna, Murray, Taylorsville, West Valley City

DPU6 - Spanish Fork

DPU7 - Centerville, West Bountiful

DPU8 - Herriman

DPU9 - Park City

DPU10 - Alpine

DPU11 - Reserved for Future Use

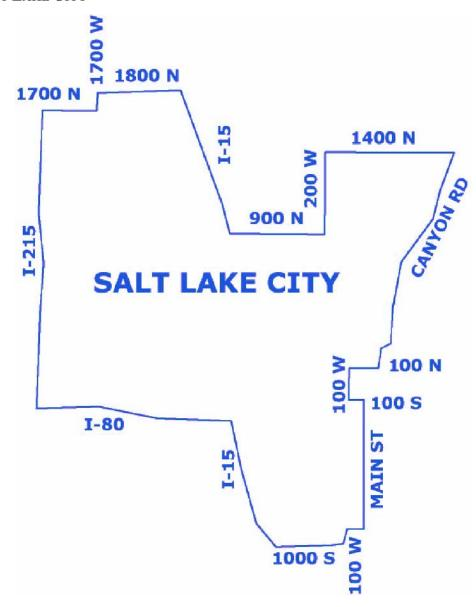
SECTION 3.5
PAGE DPU1
RELEASE: 1
EFFECTIVE: JANUARY 1, 2005

**ISSUED: DECEMBER 27, 2004** 

## LOCAL SERVING AREAS AND LOCAL CALLING AREAS

# 3.5 LOCAL SERVING AREA MAPS

# **DPU1 – SALT LAKE CITY**



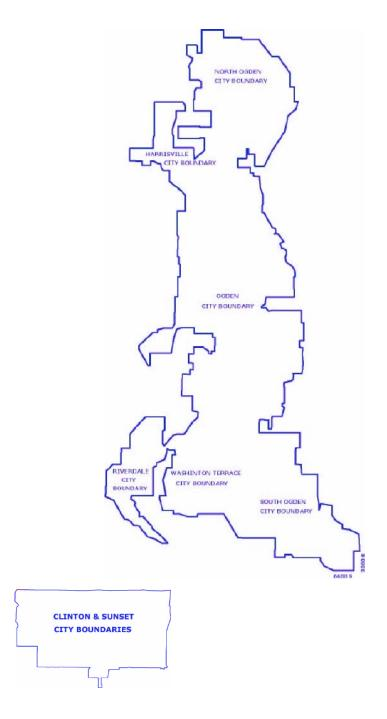
SECTION 3.5
PAGE DPU2
RELEASE: 1
EFFECTIVE: JANUARY 1, 2005

**ISSUED: DECEMBER 27, 2004** 

# LOCAL SERVING AREAS AND LOCAL CALLING AREAS

# 3.5 LOCAL SERVING AREA MAPS

# DPU2 - OGDEN



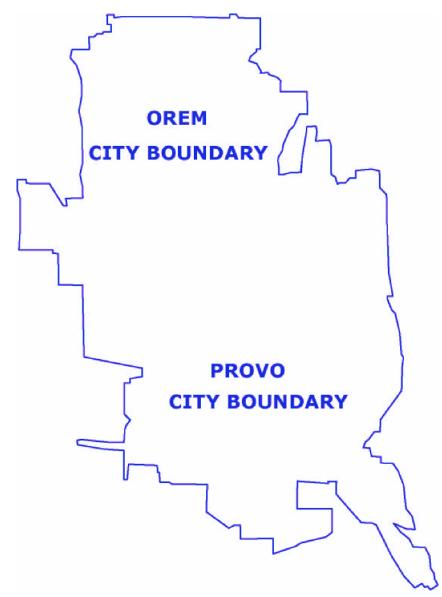
SECTION 3.5
PAGE DPU3
RELEASE: 1
EFFECTIVE: JANUARY 1, 2005

**ISSUED: DECEMBER 27, 2004** 

# LOCAL SERVING AREAS AND LOCAL CALLING AREAS

# 3.5 LOCAL SERVING AREA MAPS

# DPU3 - PROVO, OREM



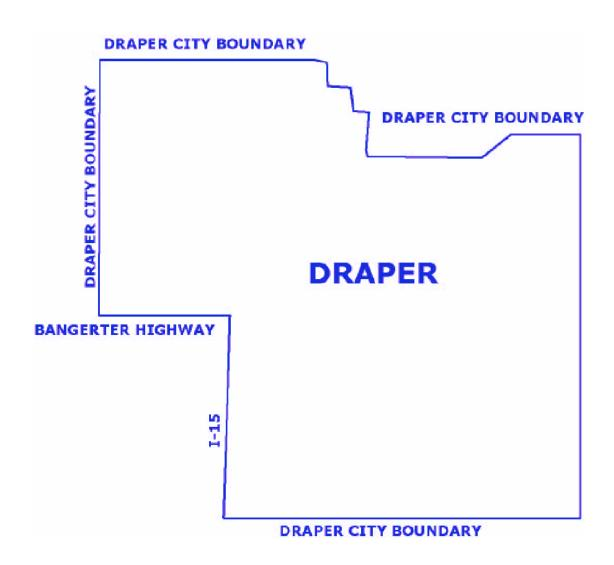
SECTION 3.5
PAGE DPU4
RELEASE: 1
EFFECTIVE: JANUARY 1, 2005

ISSUED: DECEMBER 27, 2004

## LOCAL SERVING AREAS AND LOCAL CALLING AREAS

# 3.5 LOCAL SERVING AREA MAPS

DPU4 – DRAPER



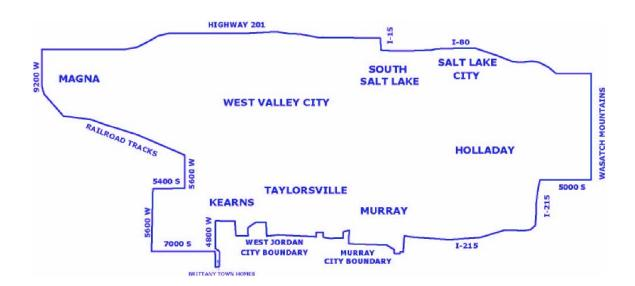
SECTION 3.5
PAGE DPU5
RELEASE: 1
EFFECTIVE: JANUARY 1, 2005

**ISSUED: DECEMBER 27, 2004** 

### LOCAL SERVING AREAS AND LOCAL CALLING AREAS

# 3.5 LOCAL SERVING AREA MAPS

DPU5 – S. SALT LAKE CITY, KEARNS, MAGNA, MURRAY, TAYLORSVILLE, WEST VALLEY CITY



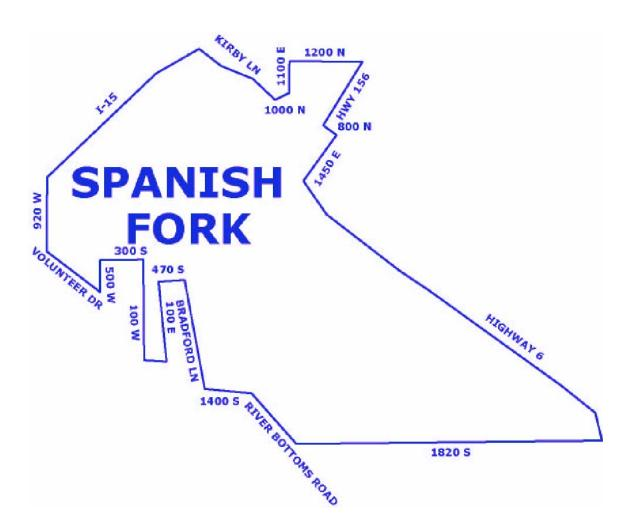
SECTION 3.5
PAGE DPU6
RELEASE: 1
EFFECTIVE: JANUARY 1, 2005

**ISSUED: DECEMBER 27, 2004** 

## LOCAL SERVING AREAS AND LOCAL CALLING AREAS

# 3.5 LOCAL SERVING AREA MAPS

## DPU6 - SPANISH FORK



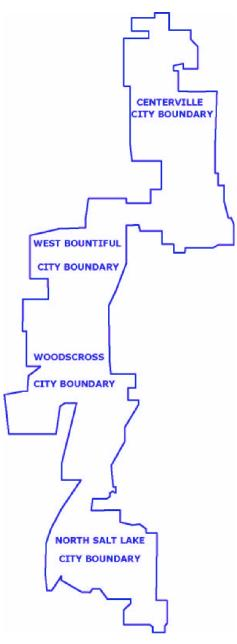
SECTION 3.5
PAGE DPU7
RELEASE: 1
EFFECTIVE: JANUARY 1, 2005

**ISSUED: DECEMBER 27, 2004** 

# LOCAL SERVING AREAS AND LOCAL CALLING AREAS

# 3.5 LOCAL SERVING AREA MAPS

**DPU7 – CENTERVILLE, WEST BOUNTIFUL** 



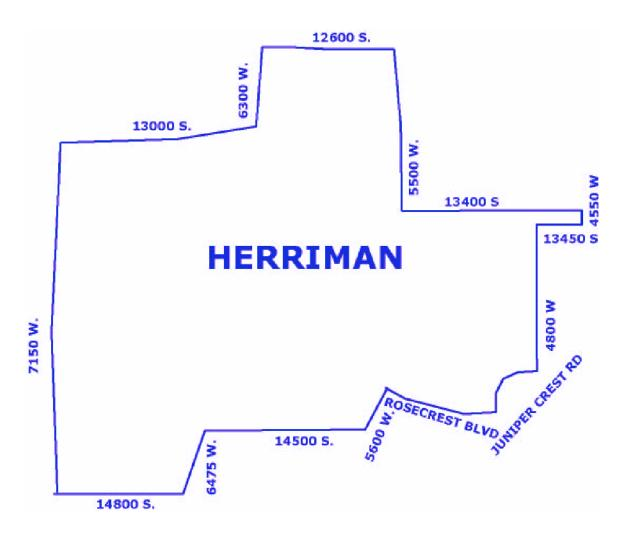
SECTION 3.5
PAGE DPU8
RELEASE: 1
EFFECTIVE: JANUARY 1, 2005

**ISSUED: DECEMBER 27, 2004** 

## LOCAL SERVING AREAS AND LOCAL CALLING AREAS

# 3.5 LOCAL SERVING AREA MAPS

## DPU8 - HERRIMAN



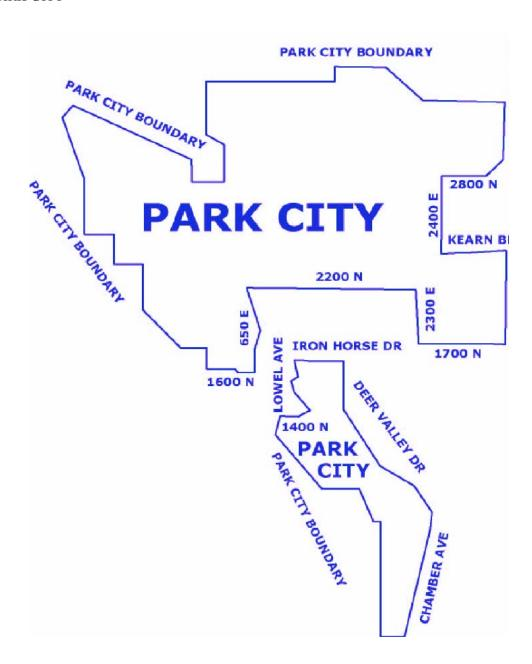
SECTION 3.5
PAGE DPU9
RELEASE: 1
EFFECTIVE: JANUARY 1, 2005

**ISSUED: DECEMBER 27, 2004** 

### LOCAL SERVING AREAS AND LOCAL CALLING AREAS

## 3.5 LOCAL SERVING AREA MAPS

DPU9 - PARK CITY



SECTION 3.5
PAGE DPU10
RELEASE: 1
EFFECTIVE: JANUARY 1, 2005

**ISSUED: DECEMBER 27, 2004** 

# LOCAL SERVING AREAS AND LOCAL CALLING AREAS

# 3.5 LOCAL SERVING AREA MAPS

DPU10 - ALPINE

